

Vol. 6 No. 4 Autumn 2024



To conserve, support and protect the park's resources by promoting education, recreation, and stewardship.

82 Cabin Bridge Road P.O. Box 62 Forksville Pa 18616

570-924-3287 friendsofworldsendsp@gmail.com

BOARD OF DIRECTORS:

Dave Engle – Chairman
Michael Scott - Vice-Chairman
Michelene Scott – Treasurer
Kyle Fawcett - Social Media
Dan Mumford - Secretary – Editor
Lisa Engle
Dave Kowalewski
Amaya Urtasun
Lisa Wilcox
Tom Yarnall
Ruth Rode – Honorary Director

"When everything looks like a magical oil painting you know you are in Autumn!"

- Mehmet Murat Ildan

Before enjoying the splendors of Autumn we look back at the summer of 2024 at Worlds End—see starting on page 11. Looking ahead, for those that plan on visiting or staying at the park this Autumn or Autumn 2025, there is important news you need to be aware of: the Cabin Bridge Road project —see page 3— and damage to hiking trails caused by Tropical Storm Debby—see page 5. Finally, we celebrate the coming season by highlighting a beautiful local fall location, Lake Jean —see starting on page 16.

Follow us on Social Media:

facebook.com/
friendsofworldsendsp
instagram.com/
friendsofworldsendsp

www.friendsofworldsendsp.org

...and on the web...

ANNUAL PUBLIC MEETING NOTICE:

The Friends of Worlds End State Park's annual public meeting will be **Tuesday**, **November 19**, **2024 at 3:30 pm** at the Worlds End State Park Office and Visitors Center. We will be reviewing the group's activities over the past year and making plans for 2025. All members and the public are invited to attend. (Please monitor our social media as the meeting date approaches in case there is a change in location or time).



Cabin Bridge Road Closure Delayed Until Autumn 2025

The bridge spanning Loyalsock Creek, which provides access to the cabin colony at the park (pictured above and to the right) will be undergoing a full superstructure replacement. This work, originally scheduled for late 2024, has been delayed until the Autumn of 2025.

As a result, reservations for the cabin colony and group tenting sites at the Park are now available for this Autumn. However, the cabins and organized group tenting sites will be **CLOSED** from September 15, 2025 until November 14, 2025 for this construction work. The closure of Cabin Bridge Road will also result in the temporary rerouting of the Loyalsock Trail. The park campground, located along Route 154, will not be impacted and will be open for its normal operating season dates.

Monitor the park's social media and future issues of THE VISTA in 2025 for updates on this project.





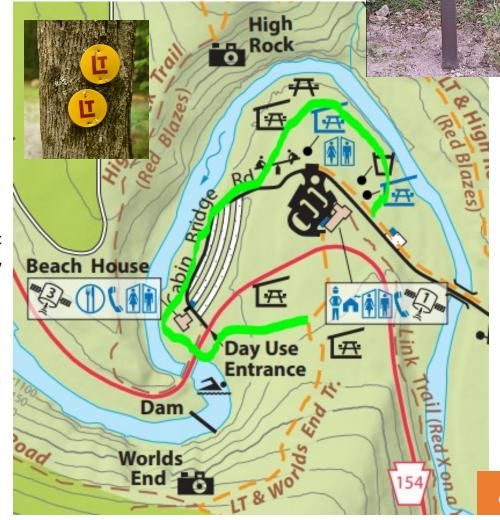
Rerouting the Loyalsock Trail at Worlds End State Park



he Loyalsock Trail, as it winds through Worlds End State Park, is being rerouted. The new route is intended to avoid the road crossing at route 154 near the park office and to better highlight the attractions of the park.

Hikers will now be guided to the beach area and to cross Route

154 by taking the walkway underneath the bridge. The trail will then go behind the snack shop, giving hikers the opportunity to get something to eat and drink. The trail then skirts the parking area and winds through the picnic area to the Cliff Pavilion. The new route will then take hikers along a nicely shaded service road that parallels the creek (see picture above) and will rejoin the traditional route near the LT pavilion (see map on the right—the new route is in green).



Aftermath of Tropical Storm Debby



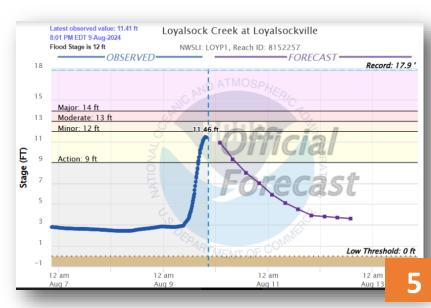
he remains of Tropical Storm Debby swept through Pennsylvania on Friday, August 9, dumping several inches of rain on the northern mountains—causing extensive damage to local roads, bridges and trails. The Double Run Nature Trail has significant damage near Cottonwood Falls. Park and Loyalsock State Forest staff are evaluating storm damage and addressing issues as quickly as possible. There may be damage on trails throughout the area and visitors should use caution when hiking this Autumn and notify park staff of any major issues. Damage reports and questions about trail conditions can be directed to the park and/ or Loyalsock State Forest offices:

PARK OFFICE: 570-924-3287

FORESTRY OFFICE: 570-946-4049

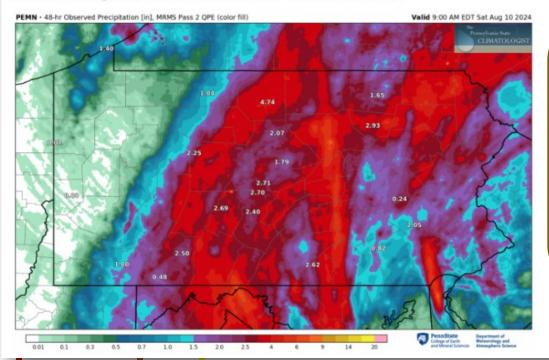
ABOVE: The Loyalsock surges under the Route 154 bridge.

BELOW: This hydrograph displays the rapid rise in the creek on August 9... rising nearly 9 feet in just a few hours.



Rainfall:

Narrow bands of rain set up over parts of the area and produced more than 6 inches of rain in spots. Much of the region received between 2 and 4 inches of rainfall.



This map displays the rainfall from Tropical Storm Debby as it moved across the state on August 9, with the red areas indicating over 4 inches of rain.

SOURCE: https://www.weather.gov/ctp/Debby09Aug2024

WANTED - CAMPGROUND HOSTS:

Being a campground host is part of the Department of Conservation and Natural Resources Conservation Volunteer program. In this position, individuals serve as live-in hosts at a state park campground. They are provided a free campsite in return for volunteer services rendered. While duties vary park to park, here are some common tasks for campground hosts:

- Assist campers by answering questions, informing about campground amenities and regulations, and giving directions around the park and locally.
- Perform light maintenance work around the park such as picking up litter, cleaning the bathrooms, and repairing fixtures.
- Help with additional tasks as requested by the park manager.

This volunteer opportunity is available at every state park in the Commonwealth that has overnight camping. Commitments to the position must be at least two weeks long, working 40 hours-a-week. Individuals interested in becoming a campground host may contact Worlds End State Park to find out more about this opportunity.



Your Contributions to the Friends at Work!

The park staff installed a dedication plaque at the campground amphitheater—thanking all of our contributors, patrons, and the park staff for making it all possible.

WORLDS END STATE PARK
Campground Amphitheater
Made possible by the Friends of
Worlds End State Park,
their generous contributors, patrons,
and the talents of the park staff and
management.

Dedicated June 2022
The 90th Anniversary
of the founding of the park



The Friends purchased a new electronic bicycle for the park that will enable rangers and maintenance staff to get around the park quickly and easily.

For the campground playground, the Friends purchased a new swing set that includes a handicap-accessible swing. The purchase included the mulch and bordering for the play area. Our thanks to the park staff for their work installing this new equipment.



Sunday Hunting in 2024:

When planning your outdoor activities this autumn, keep in mind that hunting is allowed on Sundays on the following dates:

November 17, 24, and December 1.

Hikers and cyclists should wear at least one piece of orange clothing that is visible from all directions, such as a hat, jacket, or vest. Also, consider covering your backpack with orange. Don't forget your pets! Dogs should wear blaze orange or another highly visible colored vest, leash, collar, harness, or bandana. Equestrians should also wear a blaze orange vest or hat and use an orange vest or rump sheet on your horse.

On the left: Friends of Worlds End State Park Board member Dave Kowalewski and Tuck model the appropriate hiking apparel during hunting season.

BECOME A DCNR CONSERVATION VOLUNTEER:

If you are interested in volunteering at the park, we encourage you to register. Registering brings you insurance coverage and the ability to track your volunteer hours. See more on DCNR's website:

https://www.dcnr.pa.gov/Conservation/GetInvolved/Pages/default.aspx



NEW DRIFT MINE MOUNTAIN BIKE TRAILS:

DCNR has established new mountain bike trails on top of the mountain outside Worlds End off of Coal Mine Road. A trail map is now available on DCNRs website: https://www.dcnr.pa.gov/StateForests/FindAForest/Loyalsock/Pages/Maps.aspx

Check out future issues of THE VISTA for more about these exciting new trails for cyclists.

WORLDS END FALL CLASSIC HALF MARATHON Saturday, September 28, 2024:

The Worlds End Fall Classic is a challenging half marathon that explores Worlds End State Park and Loyalsock State Forest.

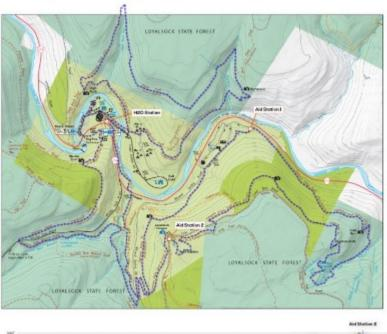
For more information check out the race's website: https://worldsendfallclassic.com/

....and how to volunteer:

https://worldsend.ivolunteer.com/worldsendfallclassic



worlds end fall classic
A WOLF IN SHEEP'S CLOTHING





Aid Station Planner		
Aid Stations	Distance	Cuta∜
Start	0.0	
H2C Station	3.8	11:30 AM
Aid Station 1	6.6	12:10 PM
Aid Station 2	10.0	1:45 PM
Finish	13.2	3:00 PM





NEW EV CHARGING STATION:

The park has installed a 2-space electric vehicle charging station. The charging station is located in the parking lot at the park visitor's center and is free to use.



FIREWOOD AVAILABLE THIS AUTUMN:

Firewood is available for sale in the cabin area and campground this Autumn - \$8.00 per bundle. Look for the self-serve kiosk near the trash dumpsters on the right as you enter the cabin area and near the two shower houses in the campground. Money from these sales funds the park improvement projects of the Friends of Worlds End State Park.

DON'T FORGET THE KINDLING OR FIRESTARTER STICKS!

Campers sometimes forget that it takes more than just the firewood to get a good fire going. Don't forget to bring dry small branches and twigs—you can sometimes scavenge around your campsite to find some—but sometimes the camping area is picked pretty clean. You can also buy commercial firestarter sticks or bricks at most home, outdoors, or grocery stores.













Summer archery

classes for all ages

campfire around the new fire-

ring at the campground

amphitheater.

was popular.

Archery range at the

Point Pavilion.

Group hike in June to

Ketchum Run.



THE VISTA — The Newsletter of the Friends of Worlds End State Park — AUTUMN 2024

Falls & Views Loop:
Exploring
the Wildness of
Worlds End State Park
and
Loyalsock State Forest

Autumn is for hiking—the beautiful foliage, the cooler temps, less humidity, and a lot fewer bugs! For your autumn hiking and exploring... taking you to over 90 waterfalls and 40 vistas, see our newest and most comprehensive hiking guide that features Worlds End and the surrounding Loyalsock State Forest *Falls & Views*Loop: Exploring the Wildness of Worlds End State Park and Loyalsock State Forest. This is a 70-page guide with 3 maps detailing over 77 miles of trails. Also available is the smaller Trails in and Around Worlds End State Park that features shorter hikes centered on the park and the forest immediately surrounding the park. These maps and guides are available from:

- The Worlds End State Park Office

- The Sullivan Review

(https://thesullivanreview.com/maps/)

- Otto's Bookstore in Williamsport.
- Keystone Trails Association (https://www.kta-hike.org/









The Friends are now selling **PURPLE LIZARD** maps at the park office! In addition to the popular **LOYALSOCK STATE FOREST** map, we are now also selling the new **PENNSYLVANIA OUTDOOR RECREATION** map featuring parks, forests, trails and recreation areas across the entire state. Also available is the **PINE CREEK** map, highlighting all the recreation opportunities of the nearby Pine Creek Valley.



first two weeks in October is when you are likeliest to catch the show at its peak. Pictured on this page is the early morning at the far eastern end of the lake at the boat launch near beach parking lot # 2. In addition to the benefit of the glowing morning light, morning is the time of day you will most likely find the lake calm and placid as to reflect the foliage—ideal for photography!

THE VISTA — The Newsletter of the Friends of Worlds End State Park — AUTUMN 2024

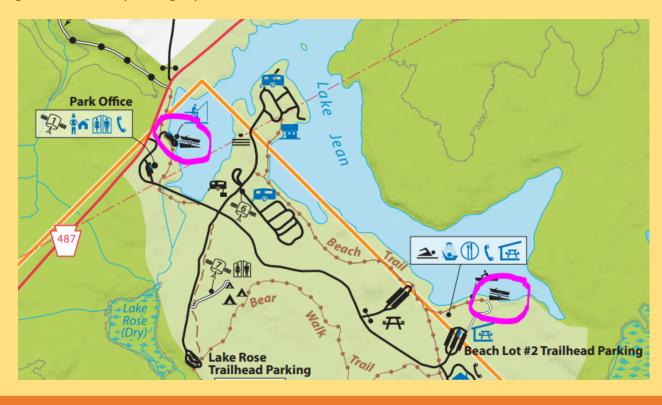


The pictures on this page feature the display found at the far western end of the lake, near the boat launch that is behind the park office. While this is also a good location in the morning, it is probably at its prettiest in the late evening as the setting sun lights up the shoreline opposite from the boat launch.

BELOW: the eastern and western boat launches (circled in purple) are ideal and easily accessible locations with plenty of parking to view and photograph the lake.







THE VISTA — The Newsletter of the Friends of Worlds End State Park — AUTUMN 2024

Join the Friends of Worlds End State Park



All we need is your email address so that we can email you the THE VISTA four times a year!

To get on our email list, see our website:

https://www.friendsofworldsendsp.org/mailing-list

Of course we always welcome contributions! To contribute, see our website

https://www.friendsofworldsendsp.org/donate

If you prefer to donate by mail, please make checks payable to the

PENNSYLVANIA PARKS AND FORESTS FOUNDATION and include FRIENDS OF

WORLDS END on the memo line. Checks should be mailed to:

Michelene Scott, Treasurer
Friends of Worlds End State Park
PO Box 62

Forksville, PA 18616



The Friends of Worlds End State Park is a Chapter of the Pennsylvania Parks & Forests Foundation, which is a 501(c)(3) non-profit organization—contributions to which are tax deductible to the fullest extent of the law. No goods or services were received in exchange for this contribution. The official registration of the Pennsylvania Parks & Forests Foundation may be obtained from the Pennsylvania Department of State by calling toll free within Pennsylvania 1-800-732-0999. Registration does not imply endorsement.

PHOTO CREDITS: Cover – Lake Jean by Dan Mumford; Pages 2-4: Dan Mumford; Page 5: Jane Swift; Page 7: Mike Scott, Rocky Finnegan; Page 8: Dave Kowalewski; Page 9: Jane Swift; Page 10: Dave Kowalewski, Jane Swift; Pages 11-13: Jane Swift; Page 14: Jane Swift, Dan Mumford Pages 16-18: Dan Mumford.